#### **Thanet Coast Project - NEKMPA**

#### Coastal Wardens 2023 Annual Forum

6pm, Thursday 16 November - Margate Visitor Info Centre

# **Part ONE**











Thanet

Coast Project

# Agenda

#### **PART ONE**

6.30pm Welcome

6:35 Thanet Coast Project & Coastal Wardens 2023 (Pages 5-26)

6:45 Short Sharp Shore: updates/presentations - pt1 (Pages 27-73)

#### **SEE PART TWO**

**Short Sharp Shore: updates/presentations - pt2** 

8.10 Climate Change - Thanet

8:30 Feedback comments - Networking, nibbles & drinks

9-9.15 **Depart** 



# **Short Presentations**

#### **PART ONE:**

1. Natural England update - NEKMPA MG-AG/Coastbusters	(Pages 27-31)
Becca Turley, Natural England	

2. King Charles III England Coast Path - short film	(Pages 32-33)
---	---------------

Laura Whitfield, Natural England Access Team

3. Is our Kelp disappearing?	(Pages 34-46)
------------------------------	---------------

lan Tittley, NEKSCAG/Kent Field Club/SeasideMuseum

4. Sea Level Change in Thanet (Pages 47-64)

**Richard & Tina Hubbard** 

5. Coastal Bird changes (Pages 65-73)

Greg Bessant, Bird Wise East Kent

#### **See PART TWO**

North East Kent



**6.Save Minster Marshes** 

Nik Mitchell, Wildlife Conservation in Thanet

7.Pegwell Bay NNR updates: The Good & the Bad

Nina Jones, Kent Wildlife Trust

8. Zero Margate Update and display panels

Sam Causer, Zero Margate



working with people for coastal wildlife



















# **NEKMPA**

# Thanet Coast Project & Coastal Wardens 2023



















#### North East Kent Marine Protected Area

# Coastal Warden Introductory Training



Delivered by Tony Child

with support from Greg Bessant & Jasmine Beveridge

202









# Coastal Warden Introductory Training Sessions 2023

# **Drum Room, Margate Visitor Information Centre**

- Sat 3 June = 6
- Fri 28 June = 22 (+2)
- = 28 new volunteers trained!

# **Incident Reports Online: 43 reports**

**8** 20230724\_114259 - ...

**2**0230724\_120131 - ...

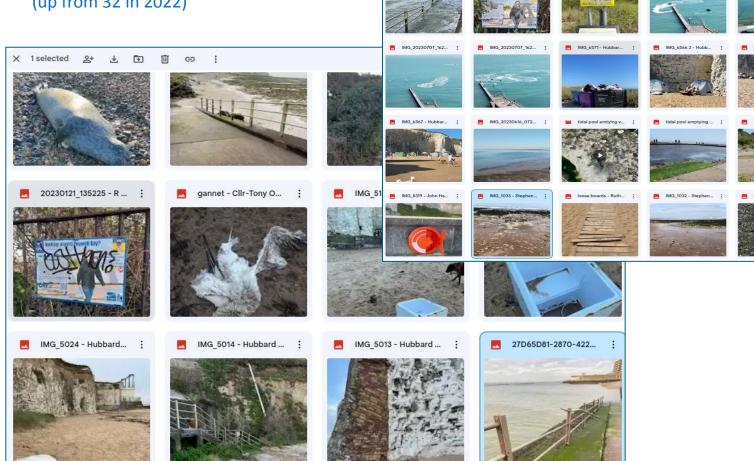
MG\_20230707\_162...

MG\_20230707\_162...

MG\_20230707\_162...

- 35 incidents; &

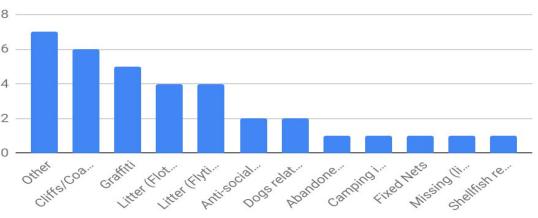
- 8 wildlife reports (1 Oct- 30 Sept) (up from 32 in 2022)



#### **Incidents reports: 35**

**2022** to 2023 (1 Oct to 30 Sept)

2023 Type of Incidents

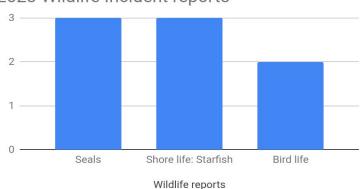


Type of Incident:

## Wildlife incidents reports: 8

**2022** to 2023 (1 Oct to 30 Sept)





Hugh 'under-reporting' on system = as more have come through outside of system - via telephone, emails, social media!

# **Coastal Activity Surveys 2023**

179 online Activity Surveys (1 Oct 2022 - 30 Sept 2023)

- highlighting activities & provides evidence for where codes of conduct are broken

- still needs streamlining Guardians of the Deep Activities and Disturbance Survey GUARDIANS OF THE DEEP Start time /20 **ACTIVITY TYPES High Tides times** Recreational Activities and Disturbance Monitoring Form Shore based Please record on a separate row: • each occurrences of recreational activity in a different location Walkers whether or not any disturbance is caused. • numbers of birds encountered even where no people Dog Walkers No of No of Code Birds Birds present - species/type and numbers on leads (from list/others) people dogs Brkn? Y/N (eg Curlew: 3, Gulls: 10, Small waders: 1 Weather (circle) off leads Cycling Rough Vind strength (circle) Jogging °C Cloud - 0%-33% Horse-riding Drones/aerial Metal detecting Cloud - 67%-100% Sunbathing/ Moderate Wind relaxing Water Based Strong Wind S Kite surfing Windsurfing Comments and Observations – non-urgent only Swimming If you are seriously concerned about anything you see, please consult your reporting advice card and contact the appropriate organisation for action. reporting advice card and contact the appropriate or generators for distance.

Comments noted on this form will not be received or processed early enough for Canoeing Diving **PWCs** Motor-boating Harvesting Active Beach Combing Bait digging Bait collecting Shellfish collecting Shore Angling **Fixed Nets Boat Angling** Long Lines WHERE? ee DISTURBANCE SCORES Always record numbers of birds encou 0 None – normal behaviour eg feeding, resting above, even when no human activity is occurring nearby Rocky shore Increased vigilance, alarm calls but stays put Where possible identify the species of birds, or note the types if you can (as Sand/heach below). If you are unsure of identification, simply note the total numbers of birds. Minor disturbance - walks/flies, max 10m Mudflat 3 Local displacement: moves, but stays within sight Small waders Divers Prom/Sea Wal Med/large waders 4 Major displacement: abandons area - out of sight Wildfowl / Waterbird Cliff-top

# Comms

### Mailchimp:

- E-News/Newsplash x4

#### Facebook:

- 2.6k followers

## Closed Facebook Group

(for Coastal Wardens)

- 136 members

Website: thanetcoast.org.uk & "online resource locker"

(for Coastal Wardens)

- X/Twitter (1,106)
- Insta











BEACH CLEANS

















#### **Beach Cleans**

0	15	31 March 2023 - Pegwell Bay
0	48	Friday 16 June - Pegwell Bay
10	39	Sat 17 Sept - Pegwell Bay
16	32	Sat 17 Sept - Birchington
9		Thur 1 Dec - Pegwell Bay
48	5	Fri 15 Sept 2023 (German sch)-Co





- TCP Online Beach Clean Advisory Service
- ☐ Great British Beach Clean
  - **Quarterly Beachwatch**
  - **Community Beach Cleans**
  - 47 beach cleans (1 Oct to 30 Sept)
  - 903 volunteers involved
  - Equipment loan to loan to 23











COMMUNITY EVENTS



















## SCAVENGER HUNTS

















childrer adults		Scavenger Hunts				
14	10	Margate - 4 April				
35	26	Broadstairs - 5 April				
12	10	Ramsgate - 6 April				
20	15	Walpole - 24 October 2023				
19	16	Botany - 25 October 2023				
22	15	Dumpton Gap - 26 October 202				

О


















SEAWEED & THEIR SECRETS

WHITE CLIFFS OF KINGSGATE







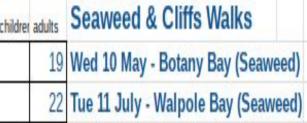


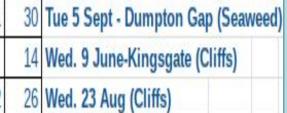




























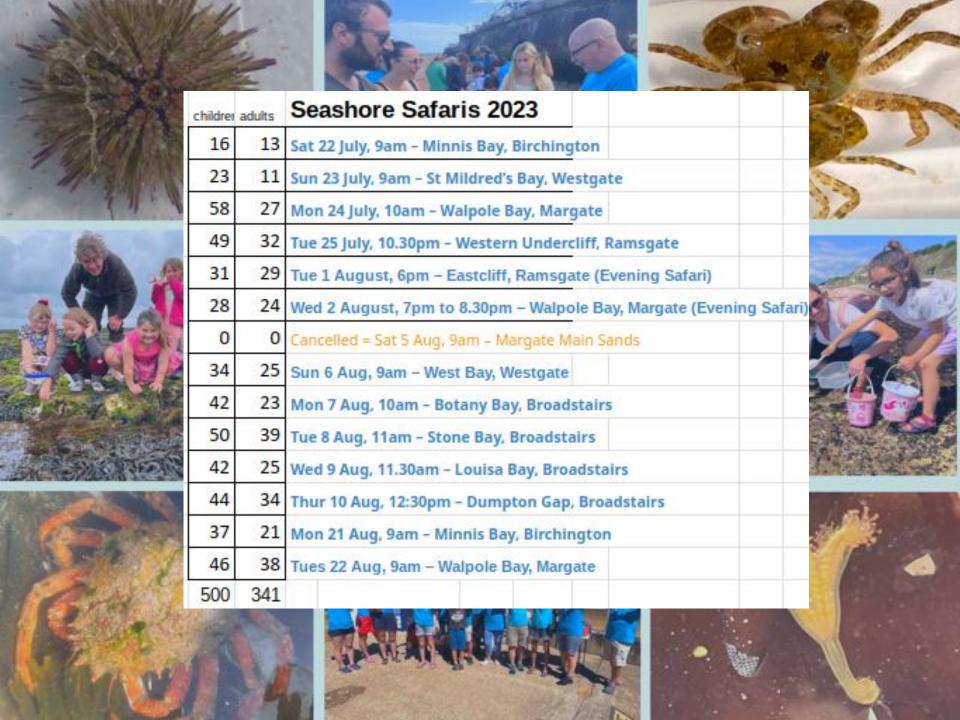
SUMMER SEASHORE SAFARIS



















SUMMER SEASHORE SAFARIS

















SUMMER SEASHORE SAFARIS











	48	-	Distribution	0	15	Folkings as	COF	1A females	
Community		5	Public	0	15	Exhibitions	605	Warden	53
Community	371	26	Public	10	48	Exhibitions	879	Warden	
Community	47	4	Public	16	39	Exhibitions	208	Warden	-
Community	50	30	Public	10	32	Exhibitions	1,539	Warden	10
Community	1	8	Public	* 4	90	Exhibitions	1,149 4380		
Community		96	Public	14	10		4300		
Community	16	18	Public	35	26				
Community	10	20	Public	12	10				-
Community		16	Public	12	19				
Community	+ +	32	Public	11	22				
Community	23	13	Public	1	30				
Community	20	75	Public		14				
Commission	555	347	Public	2	26				_
			Public	16	13				
			Public	23	11				
			Public	58	27				
				49	32				
			Public	1					
			Public	31	29				
			Public	28	24				
			Public	0	0				
			Public	34	25				
			Public	42	23				
			Public	50	39				
			Public	42	25				
			Public	44	34				
			Public	37	21				
			Public	46	38				
			Public	20	15				
			Public	19	16				
			Public	22	15				
				651	798				

13 community events (10 lin 2022) 555 children 347 adults

36 public events 33 in 2022

651 children (463 last year)798 adults (750 last year)



**5 photo competition exhibitions** - led by Bird Wise 4,380 visitors (1194 in 2022)

4 Warden events (5 in 2022) 82 attendees (72 in 2022)

**Total: 6,813 participants** 

**Volunteer Hours: 1,801** 

(1388.5hrs in 2022) SURVEYS & events

= £12k vol. days = £17K (@£9.5/hr)



# **Short Presentations**

- 1. Natural England update NEKMPA MG-AG/Coastbusters Becca Turley, Natural England
- 2.King Charles III England Coast Path short film Laura Whitfield, Natural England Access Team
- 3.Is our Kelp disappearing? lan Tittley, NEKSCAG/Kent Field Club/SeasideMuseum
- 4. Sea Level Change in Thanet Richard & Tina Hubbard
- 5. Coastal Bird changes **Greg Bessant**, Bird Wise East Kent

#### See PART TWO

**6.Save Minster Marshes** 

Nik Mitchell, Wildlife Conservation in Thanet

North East Kent 7.Pegwell Bay NNR updates: The Good & the Bad

Nina Jones, Kent Wildlife Trust

8.**Zero Margate Update** and display panels Sam Causer, Zero Margate









# North East Kent Marine Protected Areas

Scientific Advisory Group and Management Group



# Managing North East Kent MPAs



- Scientific Advisory and Management meetings restarting
- 5 Year Action Plan
- Outcomes





NATURAL ENGLAND

# **Short Presentations**

- 1. Natural England update NEKMPA MG-AG/Coastbusters Becca Turley, Natural England
- 2.King Charles III England Coast Path short film Laura Whitfield, Natural England Access Team
- 3.Is our Kelp disappearing? lan Tittley, NEKSCAG/Kent Field Club/SeasideMuseum
- 4. Sea Level Change in Thanet Richard & Tina Hubbard
- 5. Coastal Bird changes **Greg Bessant**, Bird Wise East Kent

#### See PART TWO

**6.Save Minster Marshes** Nik Mitchell, Wildlife Conservation in Thanet



North East Kent 7.Pegwell Bay NNR updates: The Good & the Bad

Nina Jones, Kent Wildlife Trust

8. Zero Margate Update and display panels Sam Causer, Zero Margate







# King Charles III England Coast Path – Ramsgate to Whitstable, Kent

More online at:

https://www.nationaltrail.co.uk/en GB/trails/england-coast-path-south-east/

SEE online video at:

https://www.youtube.com/watch?v=pFHc7ELOMPY&t=4s

# **Short Presentations**

- 1. Natural England update NEKMPA MG-AG/Coastbusters Becca Turley, Natural England
- 2. King Charles III England Coast Path short film Laura Whitfield, Natural England Access Team
- 3.Is our Kelp disappearing? lan Tittley, NEKSCAG/Kent Field Club/SeasideMuseum
- 4. Sea Level Change in Thanet Richard & Tina Hubbard
- 5. Coastal Bird changes **Greg Bessant**, Bird Wise East Kent

#### **See PART TWO**

**6.Save Minster Marshes** 

Nik Mitchell, Wildlife Conservation in Thanet



North East Kent 7.Pegwell Bay NNR updates: The Good & the Bad

Nina Jones, Kent Wildlife Trust

8. Zero Margate Update and display panels Sam Causer, Zero Margate

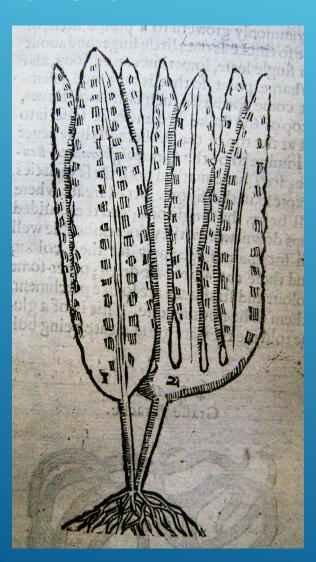


# IS OUR KELP DISAPPEARING &




Ian Tittley

# IS OUR KELP DISAPPEARING?



Sacharina latissima, Margate

Johnson & Gerard (1633) The Herbal...



Laminaria digitata zone

Botany Bay, April 1967



Laminaria digitata zone

Beachy Head, July 2009



Beachy Head

September 2023



Laminaria digitata zone

Dumpton Gap, September 2005



Dumpton Gap January 2023



Laminaria digitata zone

Ramsgate east,

••••

Willie McKnight



Ramsgate east, October 2023 Wille McKnight



Bladeless Laminaria digitata

Copt Point, Folkestone January 2023

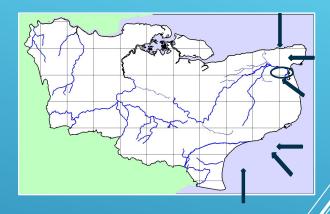


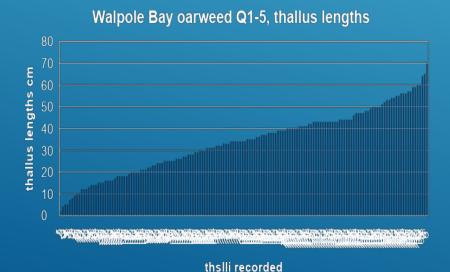
Laminaria digitata zone

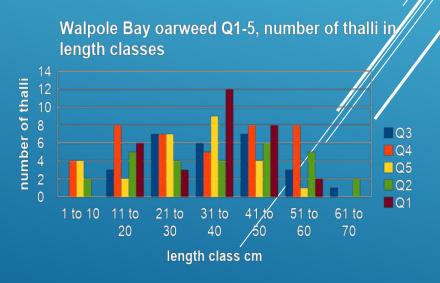
Walpole Bay, January 2023











# **Short Presentations**

- 1. Natural England update NEKMPA MG-AG/Coastbusters Becca Turley, Natural England
- 2.King Charles III England Coast Path short film Laura Whitfield, Natural England Access Team
- 3.Is our Kelp disappearing? lan Tittley, NEKSCAG/Kent Field Club/SeasideMuseum
- 4. Sea Level Change in Thanet **Richard & Tina Hubbard**
- 5. Coastal Bird changes **Greg Bessant**, Bird Wise East Kent

#### **See PART TWO**

**6.Save Minster Marshes** 

Nik Mitchell, Wildlife Conservation in Thanet

North East Kent 7.Pegwell Bay NNR updates: The Good & the Bad

Nina Jones, Kent Wildlife Trust

8. Zero Margate Update and display panels Sam Causer, Zero Margate









# Head for higher ground!

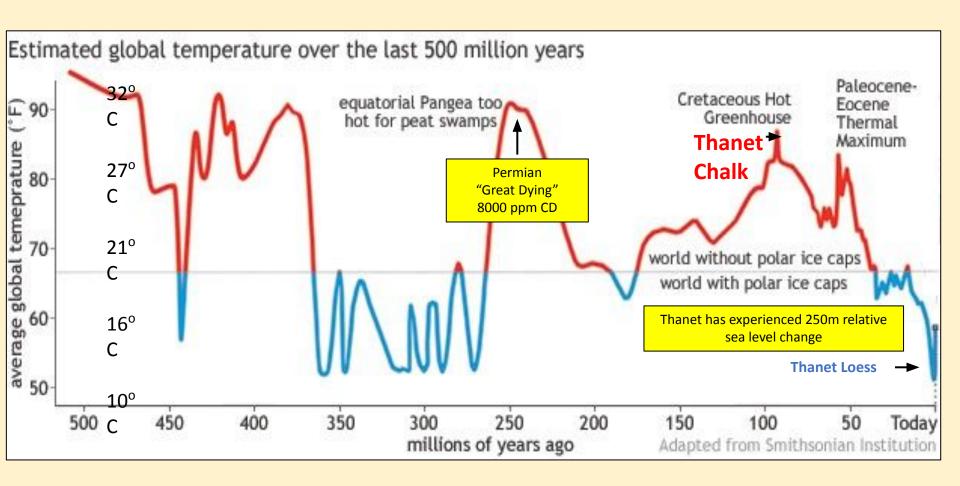
climate change discussions

Sea level change in Thanet

Richard & Tina Hubbard

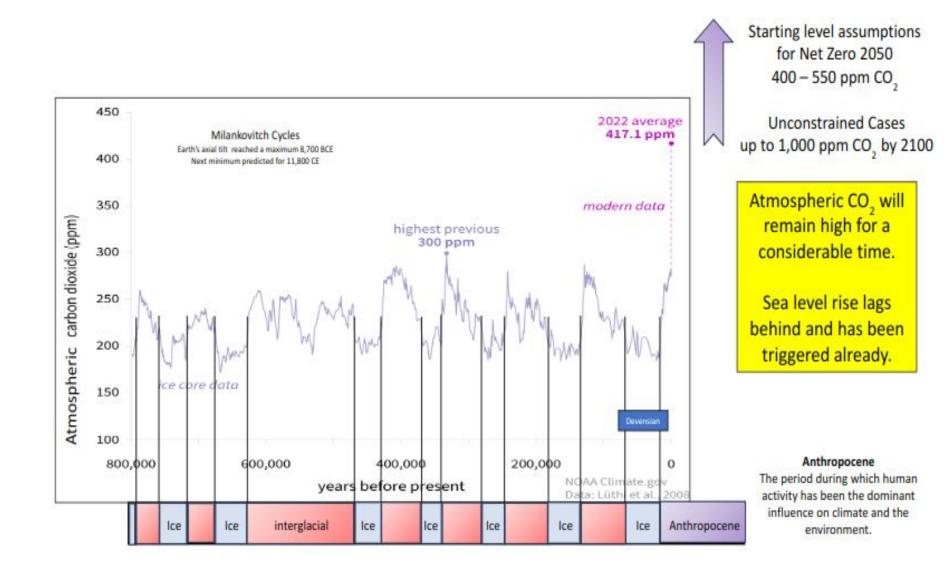
Thanet Coastal Warden Annual Gathering
Droit House, 16<sup>th</sup> November, 2023

#### Through geological time - polar icecaps are the exception, not the rule

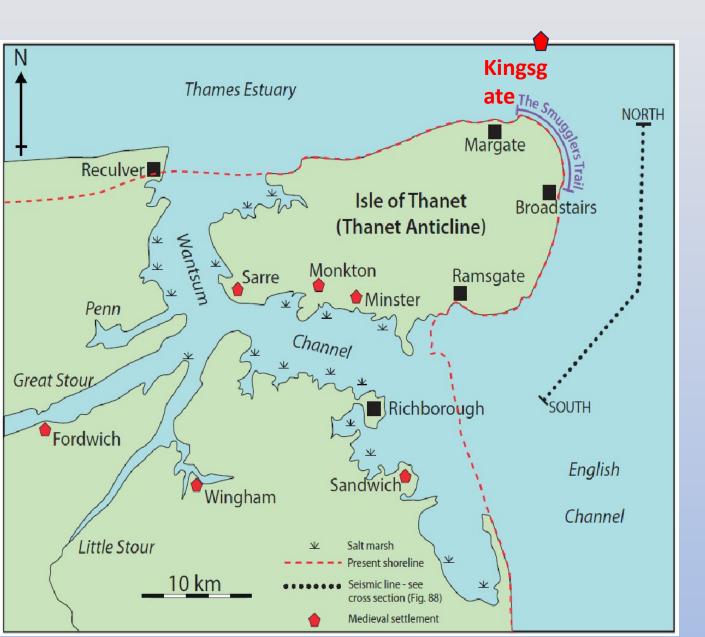


Preliminary results from a Smithsonian Institution project led by Scott Wing and Paul Huber, showing Earth's average surface temperature over the past 500 million years. For most of the time, global temperatures appear to have been too warm (red portions of line) for persistent polar ice caps. The most recent 50 million years are an exception. Image adapted from Smithsonian National Museum of Natural History.

#### Human GHG emissions have now overridden natural Ice Age processes







Sketch map in Roman times

2 m sea level rise will recreate the Isle of Thanet

2013 Tidal surge 1.5m flooded Sandwich. Water was 1m deep in the Salutation Gardens. Faversham was also flooded.











Margate sea defences will be breached & Old Town will flood.

Storm Spring (King) Tides start the flooding process.



Where is this?

Walpole Bay Pool at HW
- this will be the picture
at LW when sea level
has risen by 2m




# Foreness Point and Palm Bay

A naturally crenulated coastline left preserved above a sea wall.

The sea wall will be swamped by a 2m sea level rise requiring Southern Water to re-plumb the pumping station.

# Thanet will revert to having a naturally crenulated chalk coastline with sea caves and sea stacks







#### **Pocket Bays**


- Botany Bay Point and Whiteness Point are vulnerable to increased rates of coastal erosion.
- The King Charles III Coastal Path will be moved to landward around Arx Ruohim.
- The Captain Digby will become unsafe.
- Hackemdown Point sea wall defences will be severely tested by a 2 m sea level rise. Kingsgate Castle may (once more) become unsafe.

1989 aerial photo colourised by David Vaughan Historic England NCAP SAL AF 89 0062 4958









Artwork from Ramsgate promenade wall - Vattenfall project

#### In Summary

- Wantsum Channel flooded
- Road and rail access severely restricted
- Coastal towns at risk of flooding
- Chalk cliffs accelerated erosion with subsequent threat to clifftop buildings
- Beaches narrower where sea defences remain in place
- Marine life -?

### What urgent planning is needed in Thanet?

- Transportation links need higher ground
- Coastal towns better (higher) sea walls?
- Ports adapted

Sea level rise will happen!

# **Short Presentations**

- 1. Natural England update NEKMPA MG-AG/Coastbusters

  Becca Turley, Natural England
- 2.King Charles III England Coast Path short film Laura Whitfield, Natural England Access Team
- 3.ls our Kelp disappearing?

  lan Tittley, NEKSCAG/Kent Field Club/SeasideMuseum
- 4.Sea Level Change in Thanet Richard & Tina Hubbard
- 5.Coastal Bird changesGreg Bessant, Bird Wise East Kent
- 6.Sea Link Pegwell Bay & Minster Marshes
  Nik Mitchell, Wildlife Conservation in Thanet
- 7. Pegwell Bay NNR updates: The Good & the Bad Nina Jones, Kent Wildlife Trust
- 8.**Zero Margate Update** and display panels **Sam Causer**, Zero Margate





# birdwise.org.uk | @BirdWiseEK











**Greg Bessant - Engagement Officer** Michael Lee - Project Lead

Jasmine Beveridge - Engagement Officer

#### Wising up to Bird Disturbance









#### Decreasing species due to Climate Change

- Fall of 73 million birds in Britain since 1970
- More rainfall in UK with higher temperatures may help  $\frac{1}{3}$  of species, but the others are likely to be affected by climate change


- Some species find it hard to adapt to climate change such as the Willow Warbler and the Cuckoo as their internal clocks for migration can't adapt quickly enough to the unpredictable seasonal change

- Puffin population decline in Britain and Ireland of around 89% is projected for 2050
- Sea birds and upland bird species are found to be more vulnerable





### Species that are going to increase through climate change



#### Similar Species increase



#### Cattle egret

- Small numbers breeding in the UK, increasing numbers in Mainland Europe
- Around 20 breeding pairs and over 100 overwinter in the UK



Little Egret

- 2 breeding pairs 30 years ago in Poole Harbour
- Over 1000 breeding pairs and over 12,000 overwinter in the UK



**Great White Egret** 

- More common as Winter migrants but have bred in the UK
- Around 25 breeding pairs and over 80 overwinter in the UK



Spoonbill

- Bred in Norfolk in 2023 for the first time in 400 years
- Around 30 breeding pairs and over 120 overwinter in the UK















# Any questions?



# **Short Presentations**

- 1. Natural England update NEKMPA MG-AG/Coastbusters Becca Turley, Natural England
- 2.King Charles III England Coast Path short film Laura Whitfield, Natural England Access Team
- 3.Is our Kelp disappearing? lan Tittley, NEKSCAG/Kent Field Club/SeasideMuseum
- 4. Sea Level Change in Thanet Richard & Tina Hubbard
- 5. Coastal Bird changes **Greg Bessant**, Bird Wise East Kent

#### See PART TWO

**6.Save Minster Marshes** 

Nik Mitchell, Wildlife Conservation in Thanet

North East Kent 7.Pegwell Bay NNR updates: The Good & the Bad

Nina Jones, Kent Wildlife Trust

8. Zero Margate Update and display panels Sam Causer, Zero Margate























